### California Laurel Village Streetscape Improvements Project



#### A joint project of:



March 18, 2015

#### Agenda

Introductions5 MinutesProject Overview & Planning Process20 MinutesQuestions & Answers15 MinutesProject Survey20 Minutes



#### **Project Team**

San Francisco Public Works:

- Mike Rieger, Project Manager
- Cristina Olea, Project Manager
- Martha Ketterer, Landscape Architect
- Tony Esterbrooks, Landscape Architect
- Grace Moore, Public Affairs Officer

San Francisco Municipal Transportation Agency:

• Liliana Ventura, Transportation Engineer



#### **Project Goals**

- Improve safety
- Provide a more attractive pedestrian environment
- Improve Muni travel time
- Reinforce the neighborhood identity of the Laurel
  Village Shopping Center



#### **Project Limits**



#### **Project Elements**

- Muni Forward Transit Bulbs (sidewalk extensions)
- Code-Compliant Curb Ramps
- Pedestrian Improvements
- Sidewalk Landscaping
- Street Furnishings



#### **Project Elements**



**Bus Stop Improvements** 



**Median Planting** 







**Corner Bulb-Outs** 



Special Paving & Furnishings




Sidewalk Planting



Street Lighting

#### **Castro Streetscape**











#### Balboa Streetscape

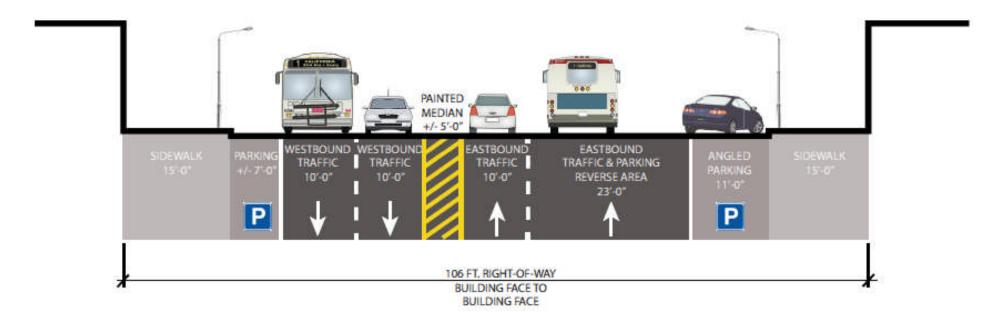








#### **Existing Site Section**





## About Muni Forward







#### **Proposal Detail: Maple and Spruce**



Remove Stop at Maple St



Traffic Signal Upgrade at Spruce St



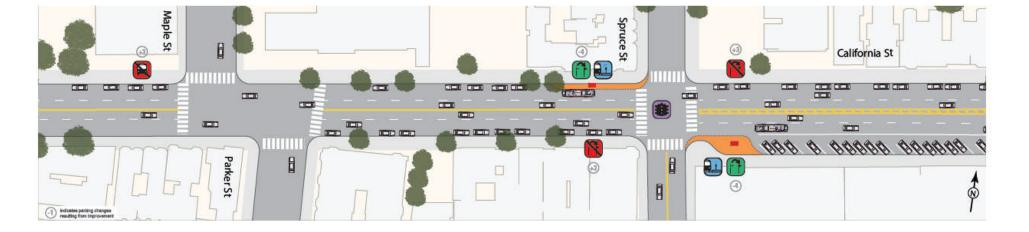
New Transit Bulbs at Spruce St

#### **MUNIFORWARD**



Relocate Stops at Spruce St



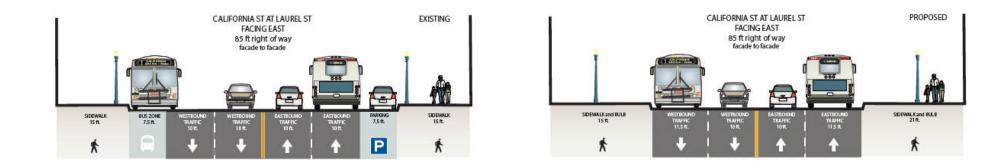




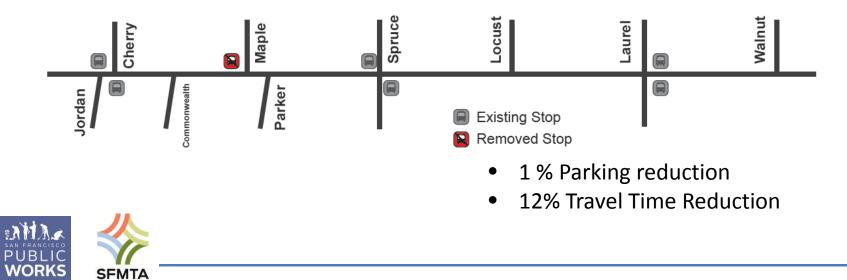
#### **Proposal Detail: Locust and Laurel MUNI**FORWARD Extend Pedestrian Bulbs at Locust St **New Transit Bulbs** Relocate Stops at Laurel St **Traffic Signal Upgrade** 8 at Laurel St T Cillin at Locust St proposed location Locust St B 8 (+1) California St CIC II (TRANIE) 100 1111 C IC III THE COLO 1 **T** CALL OF THE OWNER 3DD 00 00 0 0000 0 000000 000000 00000 0 0000 Bl 1 (A Laurel St indicates parking changes resulting from improvement East to Downtown West to Richmond District **Cross Sections**



#### **Cross Sections & Stop Spacing**



Stop Spacing Diagram



#### **Project Schedule**

- April 2015
- May 2015
- June December 2015
- January May 2016
- May November 2016

- Community Meeting #2
- Community Meeting #3 (if necessary)
- **Design Documentation**
- Project Bid & Award
- Construction



#### **Project Funding**

2011 Road Repaving & Street Safety Bond

- \$1.25M Total Project Budget Allocation
  - ~ \$800K for construction
- SFMTA Traffic Signal Upgrades
- \$325K Available



# Questions??







www.sfdpw.org

www.sfmta.com